



Introduction to the Welsh Raised Bog Resource

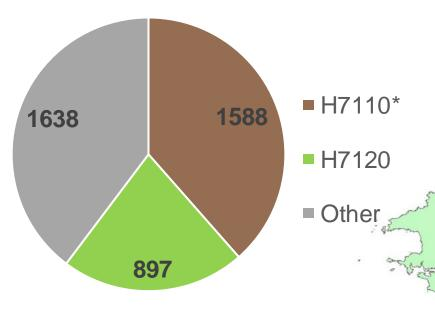


Overview of resource - NRWs New Welsh Raised Bogs Inventory

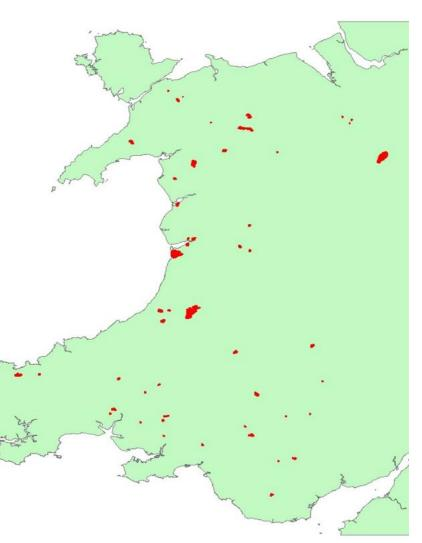


> 50 sites, c. 2x the original estimate

Total footprint c. 4120 ha



 Total extent only 5% of Welsh peat resource





Influence of past peat cutting – loss of sites

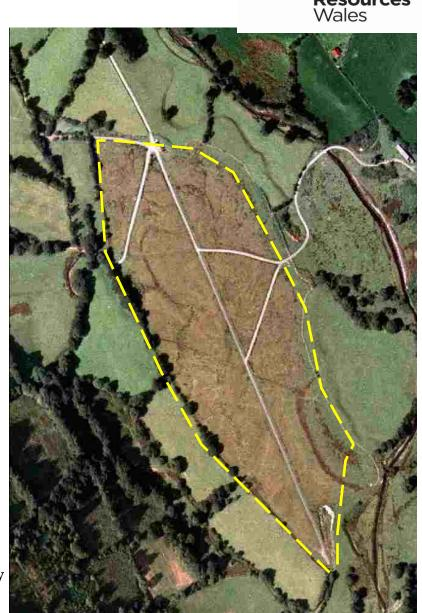
Cyfoeth
Naturiol
Cymru
Natural
Resources
Wales

'Some of the old people remember seeing three depths of peat being cut on *Y Fawnog*. In time the peat was cut away entirely down to the hard earth'.

(Jones & Davies, 1915).



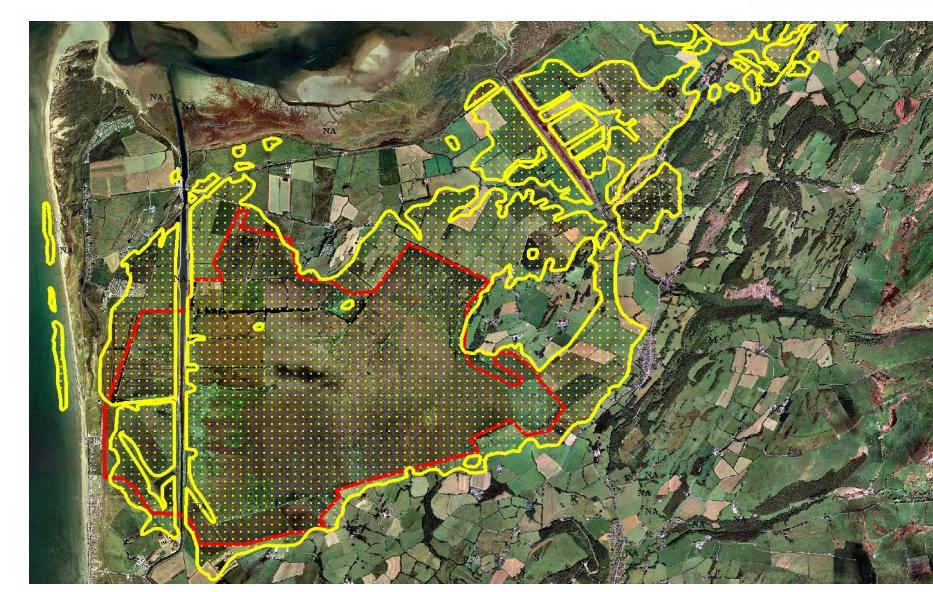
Fawnog Fawr, Dinas Mawddwy





Loss of raised bog habitat





Variation in character - size

Cors Pwll y Garth c. 40 m diameter

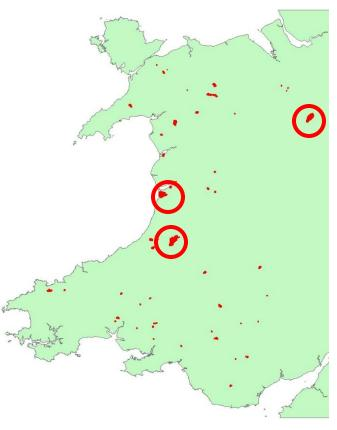
Cyfoeth NaturiolCymru Natural Resources Wales

Cors Caron Multiple domes over c. 2.5 x 5 km

Variation in character – size, sites > 200 ha








Cors Caron Multiple domes over c. 2.5 x 5 km

Loss of patterning





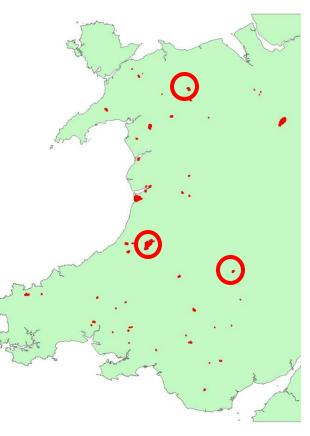


Cyfoeth Naturiol Cymru Natural Resources Wales

Loss of patterning

Scarcity of lagg fens







Loss of patterning

Scarcity of lagg fens

Truncated edges (drained/cut)

Molinia domination



Mod. bog
Degraded
raised bog
Marshy
grassland



Loss of patterning

Scarcity of lagg fens

Truncated edges (drained/cut)

Molinia domination





Loss of patterning

Scarcity of lagg fens

Truncated edges (drained/cut)

Molinia domination

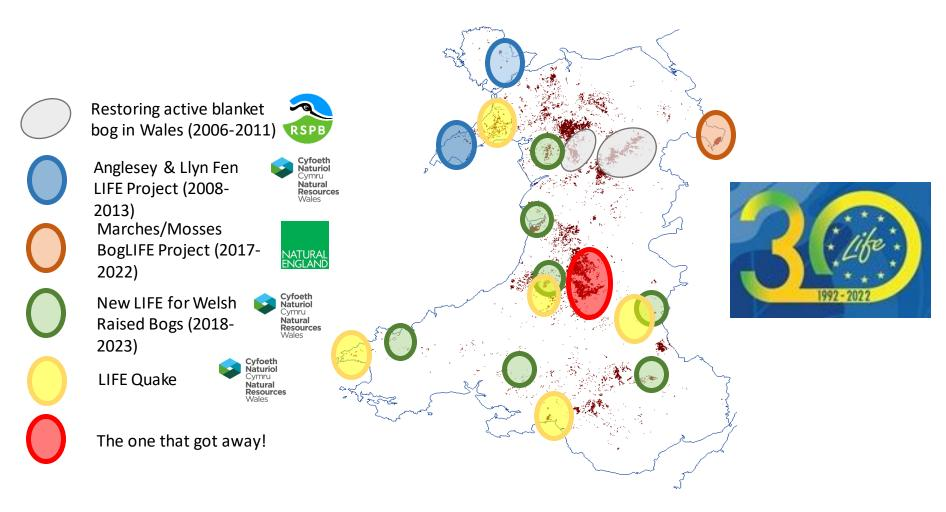
Afforestation



Allt Ddu – photo by Dave Reed, NRW

History of *LIFE* and peatlands in Wales













New *LIFE* for Welsh Raised Bogs

