Adfer Mawndir Cymru: Casglu a Rhannu Data

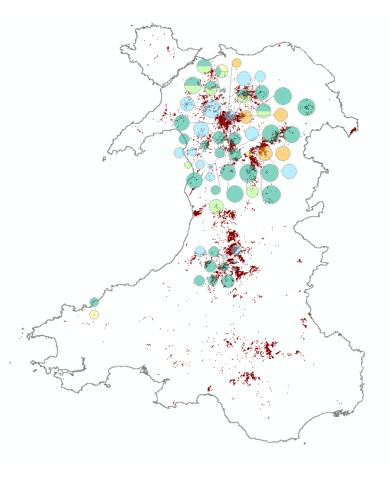
Wales Peatland Action: Data Recording, Gathering & Sharing



Dr Esther Clews, Dr Peter Jones, Dr Rhoswen Leonard







Casglu a Rhannu Data Recording & Sharing of Peatland Action





Wales Peatland Action

A co-ordinated effort to deliver and communicate peatland restoration.

Recording and Reporting of Peatland Restoration Action

- Aims, Audiences and Considerations
- Classifying Activities
- Field Recording
- Scalable Reporting
- Sharing







Gweithgareddau Adfer Restoration Activities

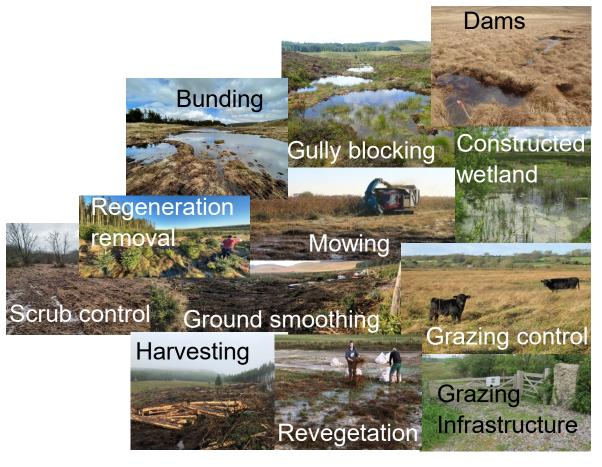




Over 100 types of restoration activity identified

Restoration Work in Wales:

- Wales Peatland Action since 2020
 - Over 60 sites
 - Direct delivery on the Welsh
 Government Estate
 - 14 Partner Organisations supported
- Past activities undertaken through NGOs, local councils and as part of LIFE-funded projects in Wales



Casglu a Rhannu Data Adfer Mawndir Recording & Reporting Peatland Action





Aim for Activities Tracking:

- Record once
- Scalable to feed into communication, analysis and reporting
- Flexible to adapt to emerging understanding of the potential impacts, without compromising raw data

Audiences:

- Statutory reporting
- GHG emissions (based on area)
- Public information
- Practitioners costing & evaluation
- Engagement of landowners

Casglu a Rhannu Data Adfer Mawndir Recording & Reporting Peatland Action





Aim for Activities Tracking:

- Record once
- Scalable to feed into communication, analysis and reporting
- Flexible to adapt to emerging understanding of the potential impacts, without compromising raw data

Audiences:

- Statutory reporting
- GHG emissions (based on area)
- Public information
- Practitioners costing & evaluation
- Engagement of landowners

Considerations:

- Standardised recording of types of activities to support collation & comparability
- Ease of field recording (retaining key info on activities)
- Reporting units Area reporting (areas of influence of action on peatland)
- Dissemination mechanisms

Math o Weithgareddau Activity Types



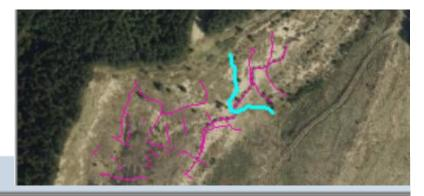


Classification – definitions of Activity Types: Coded Checklist

Activity Type	Description of Activity	GIS data type	Activity Code
Peat dam peat infill	Peat dams in ditches infilled with peat or reprofiled. Dams constructed of peat for the purpose of raising water levels within ditches and where the ditch is also infilled with peat or reprofiled. Lines should represent sections of ditches where water levels have been raised using peat dams and by infilling. Points can be added to record each dam location.	· ·	damptpt

Recording – key info to capture: what, where, when

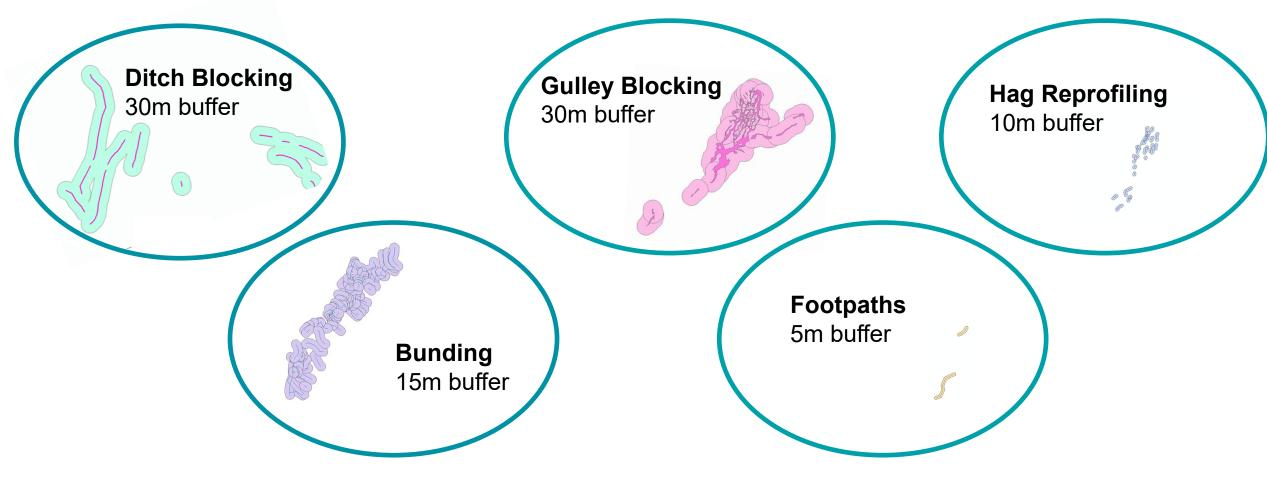
– formats GIS: points, polygons, polylines



Activity_Lines

		Site	ActType	ActCode	Length_m	Start_Date	End_Date	Comments	PrevAct	PrevType
I	١	Hirnant	plastic dam no infill	damppni	5	21/03/2022	25/03/2022		N	NA
		Carn Fflur	Contour bund	hydrocbun	103.060042	10/02/2022	18/03/2022		Υ	Scrub clearance NPAP DD C

Adrodd ar yr Ardal o Fawndir a Weithredwyd arno Reporting the Area of Peatland Targeted by Activities




Flexibility to adjust buffer widths, based on emerging understanding of the area of peatland influenced, without compromising field data

Cloddiau Mawn mewn Hectarau Bunds as Hectares





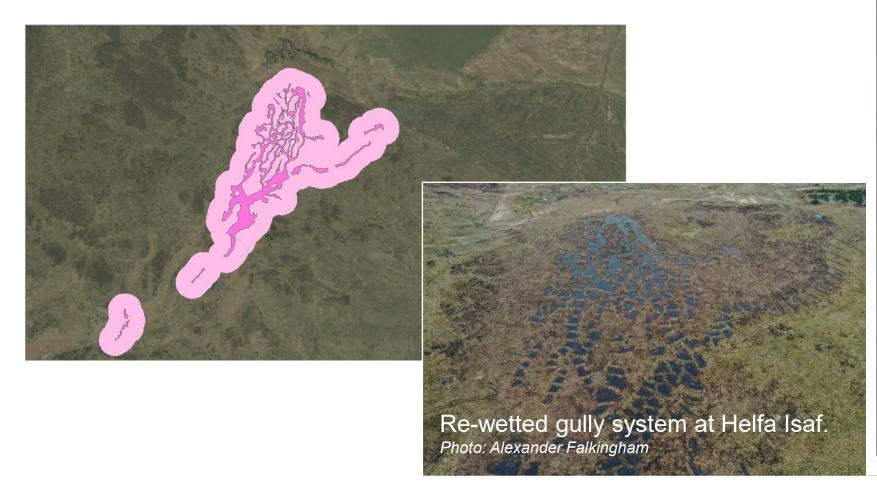
Contour bunding: 15m buffer





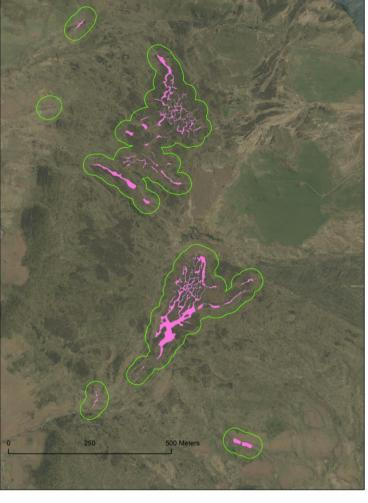
Cau Rhigol mewn Hectarau Gulley Blocking as Hectares

Gulley blocking: 30m buffer









Clystyru Gweithgareddau i Adrodd ar Raddfa Eang **Nesting Activities for Broad Scale Reporting**



Gully blocking





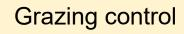






Farmyard runoff management

Grazing Management





Infrastructure





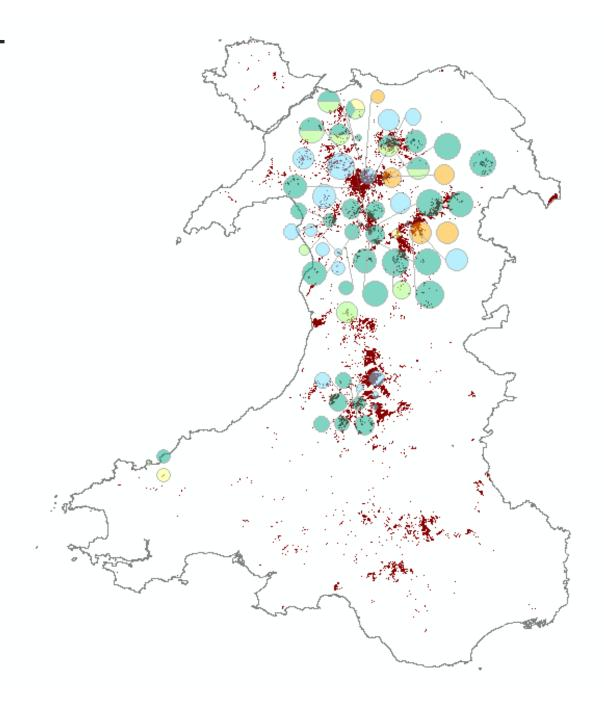
Adrodd ar Weithgareddau Reporting Activities

Wales Peatland Action FY21/22:


- 66 sites
- Over 2,000 ha activity

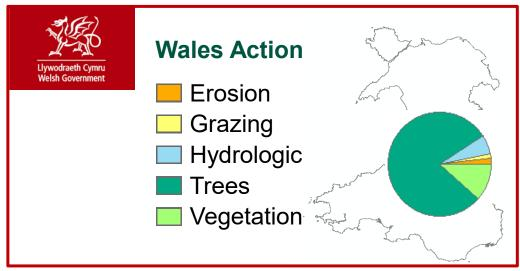
- Erosion Control
- Grazing Management
- Hydrologic Management
- Tree Management
- Vegetation Management

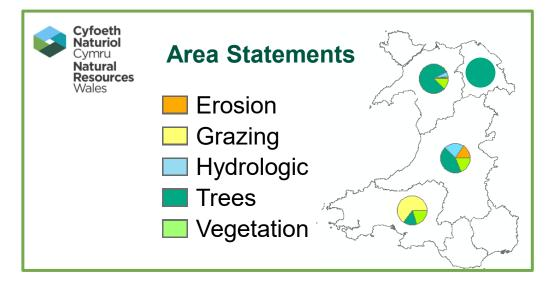
Peatlands of Wales

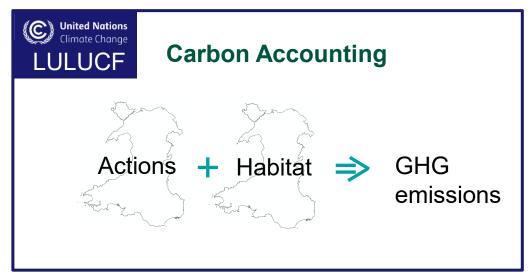


Adrodd ar Weithgareddau Reporting Activities









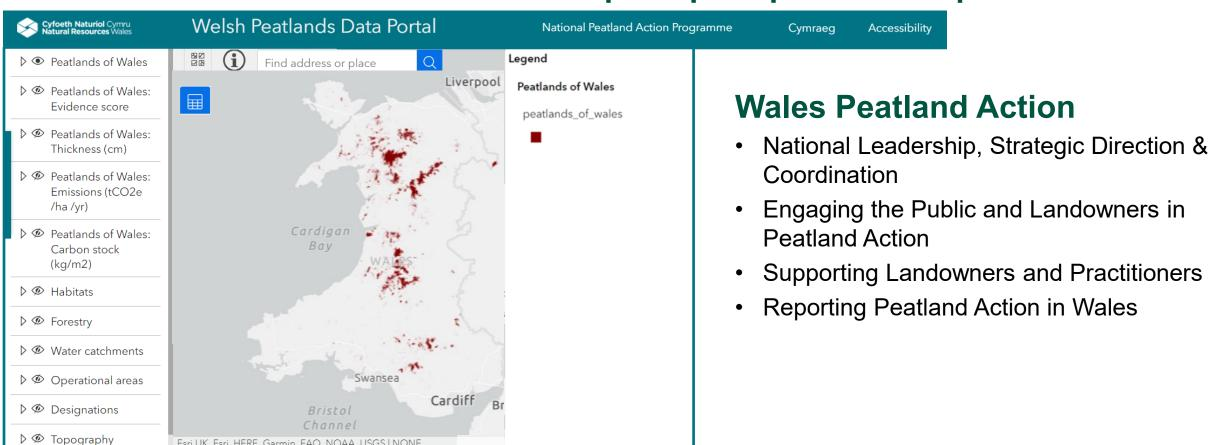
Cyfathrebu am Adfer Mawndir **Communicating Peatland Action**

Esri UK Esri HERE Garmin EAO NOAA USGS I NONE





Welsh Peatland Data Portal... a one-stop shop for peatland maps



Welsh Peatland Data Portal | Wales Environmental Information Portal (arcgis.com)

Cydnabyddiaeth Acknowledgement







- NPAP team, NRW and WG colleagues
- NPAP Partners: BBNPA, Coetir Anian, Elan Valley Trust, National Trust, Natural England, NWWT, PCNPA, RSPB, RWT, SNPA, AONBs, Local Authorities
- Peat ACTION Scotland, The Catchment Based Approach (CaBA)

Contact: NPAP@cyfoethnaturiolcymru.gov.uk

www: Natural Resources Wales / The National Peatland Action Programme

Welsh Peatland Data Portal | Wales Environmental Information Portal (arcgis.com)



@PeatlandCymru #WalesPeatlandAction #AdferMawndirCymru









